

GIS-BASED DATABASES FOR MUNICIPALITIES

CZE, Town of Sušice

11 2017

Contact Details:

Vítězslav Malý PORSENNA o.p.s. Project Manager +420 072 121, maly@porsenna.cz







Background

Sušice lies in the Plzen Region and since 2003 it has been a municipality having an extended competence for 30 villages and towns. The Town of Sušice, often called the Gate to the Šumava Mountains, lies 465 m above sea level in the Svatobor Highlands. This former royal town spreads on both the banks of the once gold-bearing Otava River on the area of 16.6 square kilometers, and has about 11,500 inhabitants.



Sušice is one of the starting points to the Central Šumava. It lies on the foothills of the Šumava on the crossroads of tourist routes and on the edge of the Šumava National Park. Thanks to its position in densely populated Central Europe, to relatively good conditions of the countryside as well as to rich water sources the Šumava is often called the "Green Roof of Europe" offering a great deal of possibilities to both active and passive relaxation.

GEOGRAPHIC DATA

- Latitude 49.2310608N
- Longitude 13.5201833E

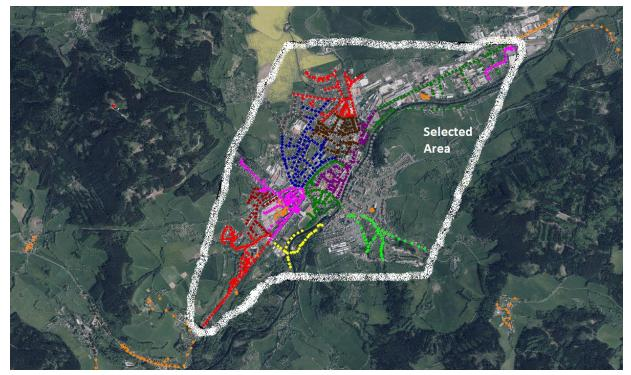
Selected area

The selected area covers almost all part of Town of Sušice; only affilated villages has been excluded (Albrechtice, Červené Dvorce, Divišov, Dolní Staňkov, Malá Chmelná, Nuzerov, Rok, Staré Volšovy, Velká Chmelná, Vrabčov, Zaluží). Center of the Town is included and placed in the hearth of Town which was also the main reason for selection of the area (pilot location). Public lighting is divided into 27 sampling sites in different parts of the town and outlying villages (see figure below). Totally, selected area covers 1 284 lighting points in Town of Sušice. Individual sampling points are divided and marked with different colors in GIS.





Figure 1, Selected Area



For the selected area, the further key strategic documents will be conducted such as Strategy of public lighting and Action plan.





1. Data acquisition/survey and collection of data

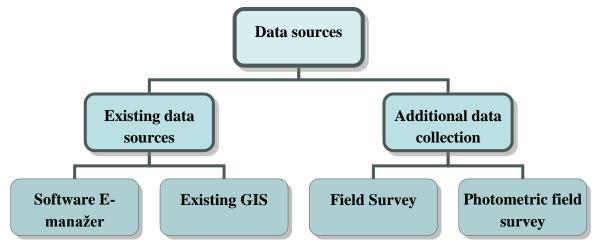
The Town of Sušice is the owner of the street lighting and responsible for the illumination of the municipality. The maintenance and operation of the system is ensured by the town company Sušické lesy a služby, s.r.o. who is responsible for the build-up and timeliness of the database, as well as the maintenance service for street lighting.

The electricity consumption of public lighting is measured for 27 sampling sites in different parts of the town and outlying villages. Totally, 1440 lighting points stand in the municipality and nearby villages administered by Town of Sušice (1284 in Town of Sušice, 155 in villages). Annual electricity consumption of the street lighting infrastructure is about 540 MWh per year. Individual elements of the public lighting system are largely obsolete. Poles and street light luminaries are, unfortunately, often renewed only if their state of disrepair.

1.1. Data sources and methodology used

Three different sources of data used in GIS have been used.

- Data from software E-manažer.
- Data from existing GIS.
- Data from additional data collection.



1.1.1. Data from software E-manažer

With the aim of creating a complex database, the Town of Sušice began the digitalization of data and the development of an energy management solution, called "E-manažer" in 2015. In this software tool, the relevant information related to municipal buildings, public lighting and energy consumption of town are recorded. At the end of 2016 it was decided that the remote data transmission system were implemented at public lighting's supply points. This represents 17 switchboards (see table below). Another 10 supply points will be included later, after verification of the pilot project.

Table 1, Supply points

No.	Address
1	5. května
2	Hájkova
3	Kaštanová (kotelna)

4	Luh (u koupaliště)
5	Na Vojtěšce
6	Nádražní (CD)
7	Nádražní (Mikloška)
8	Pod Nemocnicí
9	Pod Viničkami
10	Pravdova
11	Příkopy 11
12	Příkopy 157
13	Stupkova
14	Volšovská 859
15	Volšovy (staré)
16	Volšovy (u trafa)
17	Volšovy / Cer.Dvorce
15	Volšovy (staré) Volšovy (u trafa)

1.1.2. Data from existing GIS

The existing GIS tool of the Town of Sušice (ESRI software) provided part of the relevant GIS data about the lighting infrastructure in the city, geographical data, and organizational information (see below). Furthermore, the system provides technical information about cabling under the surface as listed below:

- Pole ID
- GPS_lon, GPS_lat (lighting poles positions and switchboards coordinates of each pilot light pole and switchboards)
- Street_Name
- Pole data (Type, Material, Height, Arm length)
- Luminaire Data (Light_Type, Lum_effic, Lum_flux, Power, Number of luminaire)

The data about public lighting have been collected in 2012 and were outdated partly. Therefore additional field survey to identify gaps and to update data have been conducted during the project (see chapter 1.1.3.).

1.1.3. Field survey

Based on data from 2012, field survey (spring 2017) of current state of public lighting was made in order to check the accuracy of data, information and to add missing data as listed below:

- Existence of remote metering
- Luminaire criteria (Light_Type, Lum_effic, Lum_flux, Power, Number of luminaire)
- Pole (Type, Material, Height, Distance)
- Arm lamp base (Type, Height, Arm length)

1.1.4. Photometric field survey

Photometric measurements was performed at 48 streets in the area representing all specific lighting situations for selected area (9 mostly used luminaires and 16 typologically similar streets). Totally, 168





measurements were done. Results of photometric measurement where linked (in Excel table) to coordinates of pillars for the area where photometric measurement was performed. For the rest of luminaires the specific calculation scheme has been formulated to calculate photometric data for them.

Figure 2, Example of Illuminance calculation

		aire A		Illum	inance	calcula	tion poin	ts	Lum	inaire B	
	1.25m 2.8	5m 2.	5m 2	2.5m	2.5m	2.5m	2.5m	2.5m 2	2.5m 2	.5m 1.25m	
0.75m 1.5m	12.4 lx	10.0 lx	1.6 lx	0.3 lx	0.1 lx	0.1 lx	0.1 lx	0.1 lx	2.8 lx	14.7 lx	Í
1010.0027302110	10.8 lx	8.8 lx	1.6 lx	0.6 lx	0.2 lx	0.1 lx	0.3 lx	0.6 lx	3.0 lx	13.0 lx	W=4m
1.5m	10.7 lx	8.2 lx	1.4 lx	0.6 lx	0.2 lx	0.2 lx	0.2 lx	0.6 lx	2.7 lx	8.8 lx	
0.75m	4)=25m					

1.2. Structure and naming of the data

The data included in GIS database is divided into 3 section. Each section has own excel table (sheet) where the data are collected.

Luminaire data

The collected data are assigned to the appropriated luminaire listed as follow: Luminaire/pole ID, GPS, switchboard ID, street name, owner of public lighting, company which is maintaining public lighting, Luminaire data (Light_Type, Lum_effic, Lum_flux, Power, Number of luminaire), Pole data (Type, Material, Height, Distance) and arm lamp base data (Type, Height, Arm length).

			Luminaire localiza	ition						Lum	inaire criteria					Pole			Arm lamp	base	
Pole_ID	Labelling	GPS_LAT	GPS_LON	Street_Name	Swit_ID	OWNED_BY	MAINT_BY	Remote metering	Light_Type	Lum_effic	Lum_flux	WAT	No.	TOT_WAT	Түре	Material	Height	Distance	Туре	Height (from the ground)	Arm length
[+]		[+]	[·]	•	[-]	[+]	[-]	[YES/NO]	E	[Im/W]	[lm]	[W]	[pc.]	[W]	[1]	•	[m]	[m]	[1]	[m]	[m]
1	1.1	49°14'0.284N	13°31'41.513E	Alšova	6	Sušice	Sušice	NO	ST 50/70W	90	6300	70	1	70	Ocelový bezpat. sloup	Ocel	4	72,7	prodloužený atyp		1,8 m
2	1.2	49°14'2.118N	13*31'39.194E	Alšova - schody	6	Sušice	Sušice	NO	Lucerna 70W SHC	90	6300	70	1	70	Historický litinový slou	Litina	3	36,4	ne		ne
3	1.3	49°14'2.867N	13*31'37.824E	Alšova - schody	6	Sušice	Sušice	NO	Lucerna 70W SHC	90	6300	70	1	70	Historický litinový slou	Litina	3	23,3	ne		ne
4	1.4	49°14'3.413N	13°31'37.049E	Alšova - schody	e	Sušice	Sušice	NO	Lucerna 70W SHC	90	6300	70	1	70	Historický litinový slou	Litina	3	43,9	ne		ne
5	1.5	49°14'4.838N	13*31'37.223E	Alšova - schody	6	Sušice	Sušice	NO	Lucerna 70W SHC	90	6300	70	1	70	Historický litinový slou	Litina	3	24,8	ne		ne
6	1.6	49*14'5.55N	13*31'37.81E	Alšova - schody	6	Sušice	Sušice	NO	Lucerna 70W SHC	90	6300	70	1	70	Historický litinový slou	Litina	3	24,1	ne		ne
7	1.7	49°14'5.339N	13°31'36.659E	Alšova - schody	e	Sušice	Sušice	NO	Sod. Halogen	N/A	N/A	250	1	250	Ocelový bezpat. Sloup	Ocel	6	50,4	ne		ne
8	1.8	49°14'6.93N	13°31'36.195E	Alšova - schody	6	Sušice	Sušice	NO	Sod. Halogen	N/A	N/A	250	1	250	Betonový sloup	Beton	6	21,5	ne		ne
9	1.9	49*14'6.485N	13*31'36.996E	Alšova - uvnitř kaple	6	Sušice	Sušice	NO	Sod. Halogen	N/A	N/A	250	1	250	NE		5	64,2	ne		ne
10	2.1	49°13'49.857N	13°31'8.963E	Americké Armády	9	Sušice	Sušice	NO	ZVON Cu Pechlát	90	6300	70	1	70	Litinový sloup Pechlát	Litina	6	27,6	Součást sloupu Ø 60	1	0,5
11	2.2	49°13'49.951N	13°31'7.591E	Americké Armády	5	Sušice	Sušice	NO	ZVON Cu Pechlát	90	6300	70	1	70	Litinový sloup Pechlát	Litina	6	32,4	Součást sloupu Ø 60	1	0,5
12	2.3	49*13'50.022N	13*31'5.976E	Americké Armády	5	Sušice	Sušice	NO	ZVON Cu Pechlát	90	6300	70	1	70	Litinový sloup Pechlát	Litina	6	30,7	Součást sloupu Ø 60	1	0,5
13	2.4	49°13'49.974N	13°31'4.488E	Americké Armády	9	Sušice	Sušice	NO	ZVON Cu Pechlát	90	6300	70	1	70	Litinový sloup Pechlát	Litina	6	26,5	Součást sloupu Ø 60	1	0,5
14	2.5	49°13'49.753N	13°31'3.239E	Americké Armády	5	Sušice	Sušice	NO	ZVON Cu Pechlát	90	6300	70	1	70	Litinový sloup Pechlát	Litina	6	29,5	Součást sloupu Ø 60	1	0,5

Luminaire data photometric data

The photometric data are assigned to the appropriated luminaire listed as follow: Luminaire/pole ID, GPS, distance to source and photometric data (Lum_flux, Lum_inten, Lum_effic, Illum, Date and Time).

Pole_ID	Pole_ID_meas		itensity measurement oint	Dist_to_source	Photometric data						
POIC_ID	Pole_ID_IIIeas	GPS_LAT	GPS_LON	Dist_t0_source	Lum_flux	Lum_inten	Lum_effic	Illum	Date_meas	Time_meas	
[-]		[-]	[-]	[m]	[lm]	[cd]	[lm/W]	[lx]	[-]	[-]	
1	1.1	49°14'0.284N	13°31'41.513E	5,8	6300	231,11	90	6,87	09.05.2017	22:00	
2	1.2	49°14'2.118N	13°31'39.194E	3,1	6300	43,15	90	4,49	09.05.2017	22:00	
3	1.3	49°14'2.867N	13°31'37.824E	3,1	6300	42,38	90	4,41	09.05.2017	22:00	
4	1.4	49°14'3.413N	13°31'37.049E	3,1	6300	42,57	90	4,43	09.05.2017	22:00	
5	1.5	49°14'4.838N	13°31'37.223E	3,1	6300	43,25	90	4,50	09.05.2017	22:00	
6	1.6	49°14'5.55N	13°31'37.81E	3,1	6300	46,32	90	4,82	09.05.2017	22:00	
7	1.7	49°14'5.339N	13°31'36.659E	6	N/A	n	N/A	N/A			
8	1.8	49°14'6.93N	13°31'36.195E	6	N/A	n	N/A	N/A			
9	1.9	49°14'6.485N	13°31'36.996E	5	N/A	n	N/A	N/A			
10	2.1	49°13'49.857N	13°31'8.963E	7	6300	368,48	90	7,52	09.05.2017	22:20	
11	2.2	49°13'49.951N	13°31'7.591E	7	6300	316,54	90	6,46	09.05.2017	22:20	
					1	T					





Switchboard data

The data are assigned to the appropriated switchboard and includes street name, GPS, Number of luminaires, Total power and consumpsion.

		Switch	oard	Lumi	inaires	Grid
Swit_ID	Street	GPS_LAT	GPS_LON	No.	Total Wattage	Consumption
[-]		[-]	[-]	[pc]	[W]	[kWh/year]
1	Křičkova	49°13'32.826N	13°30'44.524E	120	8 400	70 219
2	Na Vojtěšce	49°13'32.351N	13°30'44.683E	49	3 430	17 870
3	U koupaliště	49°13'27.869N	13°30'53.705E	33	2 310	11 333
4	Na Tržišti	49°13'46.82N	13°30'54.364E	120	9 050	38 638
5	Na Fufernách	49°13'44.936N	13°31'14.187E	95	7 070	33 707
6	Nemocnice	49°13'44.265N	13°31'29.033E	239	15950	89012
7	Nábřeží K. Houry	49°13'48.323N	13°31'15.011E	141	9873	57907
8	5. května	49°13'56.938N	13°30'52.747E	90	6360	37745
9	Pravdova	49°14'11.447N	13°31'20.516E	112	8200	41224
10	Dod Viničkami	10º11'13 926N	12º20'50 72F	20	2 2/10	11 2/17

As mentioned above, all collected data are linked to coordinates of each pole and substations in Excel table provided by WPT2 leader. Those tables are loaded in Esri software in order to create operational spatial GIS database.

1.3. SOFTWARES

The Town of Sušice has a long-term maintenance contract with the municipal utility company Sušické lesy a služby, s.r.o.. Therein the Sušické lesy a služby, s.r.o. is responsible for the maintenance of all lighting installations as well as for the data acquisition. The Town of Sušice has user license for the GIS-database "ESRI software". "ESRI software" is the geographical information system used for the internal documentation of technical infrastructure. The collection and maintenance of the data is in the responsibility of the municipal utility company.

Unfortunately, the data were recorded and entered 5 years ago and have not been updated. Current updated data of renewal or repair actions will be checked and updated by the municipal representatives to ensure topicality and supervision as well.

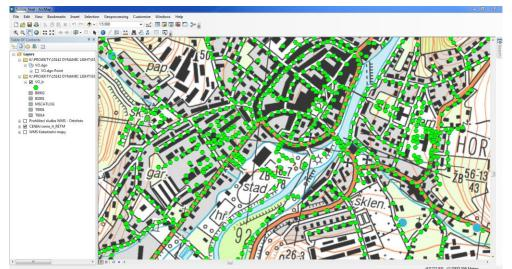


Figure 3, GIS – ESRI Software

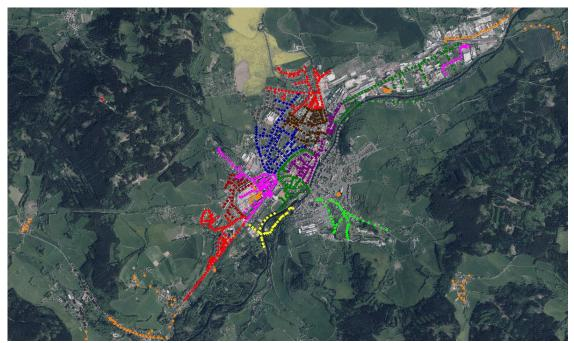




2. VISUALIZATION OF THE COLLECTED DATA

The following figure shows the poles locations. Individual sampling points are divided and marked with different colours in GIS.

Figure 4, Pole visualization



The collected data (luminaire, photometric and switchboard data) are summarized in a table automatically opened after click on particular point in map.

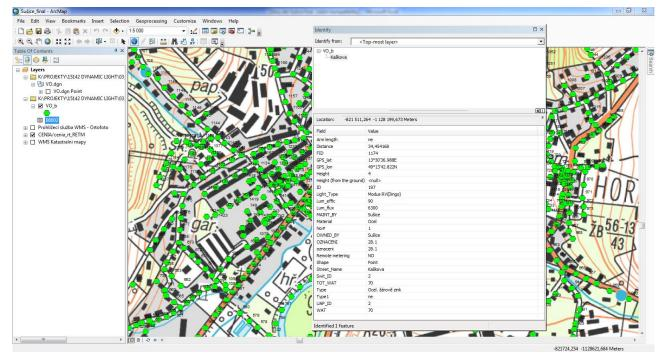
Figure 5, Table of attributes

Image: Control (Control (Contro) (Contro) (Contro) (Contro) (% @ © × ७ ल ¥ छ ∉ ⇒ छ - ष	💎 • 1:5000 3 🖎 🚺 🖉 💷 🔛 🖉					
Oliminia Otatista Otatista <th< th=""><th></th><th></th><th></th><th>_</th><th></th><th>Ф ×</th><th>Table Of Contents</th><th>31 052 45</th></th<>				_		Ф ×	Table Of Contents	31 052 45
Oliminia Otatista Otatista <th< th=""><th>Ba - I 📭</th><th>💦 🖸 🐠 🗙</th><th></th><th></th><th></th><th></th><th></th><th>330 Jan</th></th<>	Ba - I 📭	💦 🖸 🐠 🗙						330 Jan
OD mainsk DURACEU ListS 200 ListS 200 <thlists 200<="" th=""> <thlists 200<="" th=""> <thlists 200<="" th="" th<=""><th></th><th></th><th></th><th></th><th></th><th></th><th></th><th>1951</th></thlists></thlists></thlists>								1951
0 1447 6223 798 6235 447196278 1032595078 2 1446 6227 601 6277 471955444 103350718 10 10 V0.dapn 3 1468 6224 786 623 471955444 103350718 10 10 V0.dapn 4 1452 6222 786 623 471955244 10335253686 10 10 V0.dapn 10 V0.dapn 10 V0.dapn 10 <								
1 1448 52.82 000 62.88 47:155.5141 17325.9886 0	OID							1008 1000
2 1446 52.27 601 52.77 40°55 193269 193259 193269 193259 193259 193259 193259 193259 193259 193259 193259 193259 193259 193259 193	0							007
3 1450 (2.24 798 (2.24 4915 259N 133256 1392 4 1451 (2.23 797 (2.23 4915 259N 133256 1392 5 1452 (2.21 798 (2.23 4915 259N 133256 1392 7 1452 (2.21 798 (2.23 4915 159N 133256 1392 9 1453 (2.21 798 (2.23 4915 159N 133256 1392 9 1455 (2.17 798 (2.13 49155 269N 133256 1392 9 1455 (2.15 790 (2.15 49155 269N 133256 1392 10 1457 (2.16 790 (2.16 49155 269N 133256 126 11 1455 (2.15 790 (2.16 49155 269N 133256 126 11 1455 (2.16 790 (2.16 49155 20N 133256 126 15 1442 (2.61 798 (2.11 49155 (2.10 133256 326 15 1442 (2.61 798 (2.10 49155 (2.10 133256 326 16 1443 (2.2 798 (2.10 49155 (2.10 133258 326 17 1464 (2.6.9 798 (2.10 49145 (3.01 133258 326 16 1443 (2.11 718 (2.1 <td></td> <td></td> <td>201 22 2</td> <td>•</td> <td></td> <td></td> <td></td> <td></td>			201 22 2	•				
4 1451 62.23 797 82.23 49152.709N 133225.826 6 1453 82.21 798 82.21 49155.809N 133225.826 7 1454 82.21 798 82.21 49155.209N 133225.926 7 1454 82.19 798 82.11 49155.209N 133224.946 0 1455 25.16 49155.209N 133224.946 100000 1000000 1000000 1000000 10000000 10000000 10000000 10000000 10000000 10000000 10000000 10000000 100000000 100000000 10000000 100000000000 100000000000000000 100000000000000000000000 1000000000000000000000000000000000000							K:\PROJEKTY\15142 DYNAMIC LIGHT\03	
5 1452 62.22 78 82.22 49149 9771 13722 8542 6 1453 82.21 79 82.23 49149 6771 13722 1472 7 1454 62.19 79 82.19 79 82.19 79 82.19 79 82.19 79 82.19 79 82.19 79 82.19 79 82.19 79 82.19 79 82.19 79 82.19 79 82.19 79 82.19 49145 50 137224 3425 65 137224 3425 1471144 148114							E VO b	
7 1454 (2:19 798 2:19 49145 6721 173249 346 6 1455 (2:16 778 (2:11) 791 791 (2:11) 791 (2:11) 791 (2:11) 791	5							12 0 0 28 0 0 0 0 0 0 0 0 0 0 0 0 0 0 0 0
-1 1434 2439 -792 2118 441138 274 10248 248							E 0002	
9 1498 217 291458 217 291458 217 291458 217 291458 217 291458 217 291458 217 291458 217 291458 217 291458 217 291458 217 291458 217 291458 217 291458 217 2			793 82.1	· · · · · · · · · · · · · · · · · · ·				
10 1457 22.16 49145.4091 13242.437E 11 1455 25.5 780 21.6 49145.4091 13242.437E 12 1459 25.1 780 21.4 49145.4091 13242.465E 14 1469 22.1 780 21.4 49145.1091 13242.465E 14 1469 22.1 770 22.1 49145.1291 13242.465E 16 1463 22.1 49145.1291 13242.465E 1456 16 1463 22.1 49145.1291 13242.465E 1456 16 1463 22.0 778 21.0 49145.1291 13324.465E 17 1464 29 788 29 49145.01331 13323.304E 498 16 1465 22.7 1400 49144.2690 133375.501E 133375.502E								The had
11 1458 02.14 789 02.15 49°1454.00N 137224 1055 12 1459 02.14 789 02.14 789 02.14 789 02.14 13 1460 02.13 779 02.13 49°1452.05N1 137224 1655 14 1461 02.12 789 02.13 49°1452.764H 137224 1655 16 1461 02.12 789 02.13 49°1451.703H 137224 1655 16 1461 02.12 789 02.13 49°1451.703H 137224 1655 16 1461 02.12 789 02.13 49°1451.703H 137224 1655 16 1465 02.8 728 02.9 49°1449.009H 137232 1326 16 1465 02.8 728 02.8 49°1449.009H 13723 1326 16 1465 02.7 410H 41142 5984H 137359 5325 17 1464 114.1 1272 114.1 49°142 5984H 137359 5325 18 1469 114.6 1161 114.6 49°142 5984H 137359 6352 17 1474 718 1181 114.0 49°142 5984H 137359 6352 17 1472 114.3 1181 114.0 49°1420 808H 137358 6352 18 1472 114.3<								
12 1458 22.14 788 22.14 491457.0541 133244.6552 13 1468 22.12 788 22.12 491457.0544 133244.6552 14 1461 22.12 788 22.12 491457.0744 133244.6552 16 1464 22.12 788 22.12 491457.0714 1332424.6552 17 1464 26.10 491450.1334 133252.0527 133253.3564 18 1465 22.7 4914 491450.0334 133253.3564 18 1465 22.7 4914 4914450.0804 13323.3562 20 1467 14.14 112.11 14.6 491442.5584 13333.558.55 20 1467 14.4 118.1 14.4 491422.5884 133335.585 21 1467 14.8 118.4 491423.2801 133335.858 1433.138.332 22 1467 14.4 118.1 14.4 491423.2801 133335.858 1433.138.332 23 1477 14.4 118.1 14.4 491423.2801 133335.858							WMS Katastralni mapy	17925 A 1993
13 1460 26:13 778 20:13 49*1452.7644 133*224.4525 14 1461 26:12 778 20:13 49*1451.7234 133*224.4525 15 1462 26:11 778 20:11 49*1451.7234 133*224.3525 15 1462 26:11 778 20:11 49*1451.7234 133*224.3525 16 1463 26:20 778 20:3 49*1450.2034 133*223.1325 16 1465 28:3 772 28:3 49*1449.8084 137*150.5025 20 1467 141.11 12725.1345 133*150.5025 110*144 49*1425.5044 133*150.5025 21 1468 14.6 1167 114.1 49*1425.5041 133*155.5052 110*144.4 49*1425.5041 133*155.5052 22 1469 114.6 1181 114.4 49*1422.50541 133*155.5052 110*146.402 110*146.402 110*146.402 110*146.402 110*146.402 110*146.402 110*146.402 110*146.402 110*146.402 110*147.402 110*146.402 110*146.402 110*146.402 110*146.402 110*146.402 110*146.402							10 million (10 mil	
14 1461 16212 768 82.12 491451.67114 133228.2722 15 1442, 82.11 768 82.11 491451.07114 133228.2722 16 1443, 82.10 768 82.10 491450.51231 133228.1672 17 1444, 82.9 778 82.0 491450.51231 133228.2722 18 1445, 82.10 778 82.0 491450.51231 133228.1672 16 1465, 82.8 778 82.0 491450.51231 133228.272 10 1465, 128 778 82.0 491450.51241 133239.822 20 1468 148 148 491422.85441 133154.6982 21 1469 148 148 491422.85941 133154.6982 22 1469 148 148 149142.25941 133154.6982 23 1470 148 144.3 491422.8911 133159.6986 24 1471 148 144.3 491422.8911 133159.6982 25 1472 147 148 144.3 491422.8911 133159.6982 <								
15 1462 82.11 778 82.11 491451231 132284727 16 1463 82.10 778 82.10 491451231 132284727 17 1464 82.8 778 82.10 4914501231 132284727 18 1463 82.0 778 82.10 4914501231 132284727 19 1464 82.8 778 82.0 4914501231 132284727 19 1464 82.8 778 82.0 491450331 132284727 10 1467 114.11 4914250804 1331509322 21 1468 114.6 1181 1411 4914250804 133155092 22 1469 114.6 1181 141.4 4914220804 133155092 22 1469 114.6 1181 141.4 4914220804 133155092 23 1407 114.4 1188 114.4 4914220804 133315632 23 1407 114.4 1188 114.0 4914220804 133315632 24 1471 14.4 1188 114.1 4914220804 133315632 27 1474 769 709 769 78 4914205804 133315632 28 1477 761.0 711 76.10							59	77.53%
17 1464 29 783 29 4914501331 1323213042 18 1465 26.8 770 28.3 4914501331 1323213042 18 1465 26.8 770 28.3 4914501331 1323213042 19 1469 22.7 4949 4944 4948 4948 21 1469 14.4 110 1232130282 123155082 22 1469 14.4 1197154082 123155082 23 1477 114.8 114.4 491422091 132315082 24 1471 114.4 1181 114.4 491422091 25 1472 1183 114.4 491422091 152315082 26 1477 118 114.4 491422091 152315082 27 1477 19 170 75.9 770 75.9 28 1477 114.7 118 114.4 491422091 153150802 29 1470 76.1 771 78.1 491422091 153150802 29 1477 79 78.1 491422091 153150802 29 1477 718 1171 76.1 491422091 153	15	1462 82.11	785 82.1					
18 1465 26.8 726 26.8 491449.0004 1372313.202 19 1466 862.7 4104b 4104b 4104b 20 1467 114.11 12721 114.11 491425.984.1 173715.9322 20 1467 114.11 1272 114.11 491425.984.1 173715.9325 21 1468 1427 114.2 491425.984.1 173715.9325 163715.9325 22 1471 114.2 1181 144 491425.989.1 123725.9386 25 1472 114.3 1181 114.3 491425.890.1 123725.9386 26 1472 1473 1181 114.3 491425.890.1 123726.936 26 1472 114.3 1181 114.1 491425.890.1 123726.936 27 1474 1182 114.1 491422.890.1 123726.936 123725.936 28 1473 116.3 491422.890.1 123715.956.8 123715.936.936 123725.9356 28 1479 71.3 71.1 491422.290.1 12372	16	1463 82.10	784 82.1		49°14'50.512N	13*32'35.167E		
19 1468 26.7 40ub 40ub 40ub 20 1447 144 1427 141 1279 114.11 491425.9644 133145.0532 21 1468 114.8 1270 114.8 491425.9544 133145.0532 22 1469 114.6 114.7 491425.9544 133145.0532 23 1470 114.7 1180 114.7 491427.6581 133145.6032 24 1471 1180 114.7 491427.6581 133145.6032 133145.6032 24 1471 1180 114.7 491427.6581 133145.6032 14314.0 25 1472 16.1 491427.6581 133145.6032 1441.0 1491.0 26 1477 1180 114.4 491427.6581 133159.6352 1472.757.0 140.0 1491.0 1491.0 29 1476 76.10 7712 76.10 491422.5911 133145.625 133159.6032 133142.014.0 133159.6032 30 14477 76.1 7711.76.1 491422.5911 1333257.5026 133							27	970 970
20 1467 114.11 1270 114.11 491425.9844 193156.952 21 1468 114.8 1271 114.8 193156.952 22 1469 114.8 1161 1144 491425.9844 193155.952 22 1469 114.8 1161 1144 491422.9894 193155.952 24 1467 114.3 1181 114.4 491422.9894 193155.852 25 1472 114.3 1181 114.3 491422.9891 173156.352 26 1472 114.3 1161 491422.9891 173156.352 173156.352 27 1474 1182 114.1 491422.9891 173156.352 173156.352 28 1472 114.1 1181 114.3 491422.9891 173156.352 28 1477 116.1 491422.9891 173156.352 173156.352 29 1476 117 1171 111 491422.9891 1731576.352 29 1477 114.3 491422.9891 1731576.352 193156.352 193156.352								
21 1448 142 148 49*14259344 133*155616 22 1448 148 147 148 147 148 23 1447 1147 1188 1147 49*14259804 133*155516 23 1470 1147 1188 1147 49*14259804 133*155516 24 1477 1183 114.1 49*14259804 133*1556396 25 1472 114.3 1184 143 49*14258014 133*1556396 26 1472 114.3 1184 114.3 49*14258014 133*1556396 26 1472 114.3 1184 114.3 49*14258014 133*1556396 26 1472 16.0 70 15.0 69*14258044 133*1556396 29 1479 76.1 771 76.1 49*14258044 133*157696 30 1480 76.15 714*128.0 133*252.0798 13*252.0798 32 1449 76.14 774 76.16 49*142.28044 133*257.0798 32 1449 <t< td=""><td></td><td></td><td></td><td></td><td></td><td></td><td>7</td><td>971 J J / K</td></t<>							7	971 J J / K
22 1460 1160 4014226804 133155.561E 23 1470 114.4 414226804 133155.561E 24 1470 114.4 1180 114.4 4914226804 25 1470 114.4 1180 114.4 4914222804 133155.561E 26 1470 114.4 1180 114.4 4914222804 133155.561E 27 1470 7.9 7.0 7.6 491422.5801 133155.561E 27 1472 7.9 7.7 167 7.6 0 491422.5801 133156.20E 28 1470 7.6 7.0 7.6 0 491422.5801 133156.20E 28 1470 7.6 7.0 7.6 0 491422.5801 133156.20E 29 1470 7.6 7.0 7.6 491422.5801 133156.20E 29 1470 7.6 7.1 7.1 7.6 491422.5801 133156.20E 30 1407 7.6 7.7 7.6 19252.707E 193156.60E 31								
23 1470 1147 1188 1147 491427.6654 173786.396E 24 14471 1143 1143 491422.0290 13320.916E 25 1472 114.3 1184 114.3 491422.0290 13320.916E 25 1472 114.3 1184 114.3 491422.0200 13320.916E 26 1472 114.3 1184 114.3 491423.0801 133379.635E 27 1447 26 700 78.9 491422.0801 1533740.642E 28 14477 78.1 700 78.9 491422.0501 1533750.758E 30 14477 78.12 7712 76.12 491422.559H 1533725.935E 31 14470 76.13 7712 76.14 491422.020N 133225.935E 32 14480 76.15 491422.02N 133225.935E 133229.075E 32 14480 76.16 7716 76.16 491422.02N 133225.935E 34 14610 76.16 7716 76.16 491422.02N 133229.075E								7,233
24 1471 114.4 1185 114.4 491-1/22.29h 13270.816E 25 1472 114.3 1181 114.3 491-1/22.29h 132139.632E 28 1472 114.1 1182 114.1 491-1/22.29h 132139.632E 28 1472 114.1 1182 114.1 491-1/22.29h 132139.632E 29 1470 761 770 761.0 491-1/22.29h 132139.632E 29 1470 761.1 771 761.1 491-1/22.29h 132139.632E 29 1470 761.1 771 761.1 491-1/22.29h 132139.632E 29 1470 761.3 711 641-1/22.29h 13239.227.28E 29 1470 761.3 711 761.5 491-1/22.29h 31 1473 76.1 711 761.5 491-1/22.278E 32 1473 76.16 491+1/22.570.6 13225.227.1876 34 1493 76.16 491+1/22.570.1 13211.6376 35 14421 162.7 491+1/22.5131								ALLENS I TONS
25 1472 114.3 1184 114.3 491428081N 17337596392 28 1472 114.1 1182 114.1 491431080N 17337596392 27 1474 76.9 709 76.9 491421080N 17337643022 28 1473 76.10 701 76.10 1937165402 28 1473 76.10 711 76.10 1937165402 28 1473 76.10 711 76.11 711 76.11 28 1473 76.10 711 76.11 711 76.11 711 76.11 30 1400 76.13 711 76.11 711 76.13 771 76.13 771 76.14 491420.20N 137252.925 22 1479 76.14 771 76.16 491422.20N 137252.925 23 14.040 76.16 491422.20N 137252.925 24 1479 76.16 491422.20N 137252.925 24 13728.926 26 26 26 26 27 491420.20N 137252.925 26 26								
27 14747,79.9 709 709 79.9 49*1421.603.1 133*145.646 28 14757 76.10 710 70.10 49*1422.05441 133*157.566 29 14767 76.10 711 76.11 49*1422.0591.1 153*157.566 30 14777 76.12 712 76.11 49*1422.0591.1 153*157.566 30 14777 76.12 712 76.11 49*1422.0591.1 153*157.566 31 14497 76.14 77.14 76.14 49*1422.0591.1 153*25.502.5 32 14797 76.14 77.14 76.16 49*1422.0591.1 153*25.502.5 33 14607 76.15 49*1422.0591.1 153*25.502.5 153*25.502.5 34 14617 76.16 49*1422.0591.1 153*25.502.5 35 1462.16.27 49*1420.5034.1 153*27.11.6705 36 1462.16.28 49*1422.0594.1 153*116.5075 36 1463.16.28 49*1420.5034.1 153*117.6325 36 1463.16.28 49*1420.5034.1 153*117.6325 37 1463.16.28 49*1420.5034.1 153*117.6325 38 1463.16.28 149*16.28 149*17.6325								
28 1475 7610 710 78.10 491422.0544 1337155.05E 29 1476 76.11 711 76.12 1331155.05E 30 1477 76.12 771 76.12 1331155.05E 30 1477 76.12 772 76.12 491422.5594 133155.05E 31 1477 76.12 771 76.14 491422.5294 133725.728E 32 1499 76.14 714 76.14 491422.6201 133225.522E 32 1499 76.14 714 76.14 491422.6201 133225.522E 34 1461 76.15 716 76.16 491422.6201 133225.522E 34 1461 76.15 716 76.16 491422.6201 13322.522E 35 1461 15.22 149 16.29 491423.6301 133211.679E 36 1461 15.29 149 16.29 491423.6801 133211.679E 37 1454 16.29 491423.6804 133211.679E 133211.679E 133211.679E	26				49°14'31.88N			N 10-13
28 1476 76.11 711 76.11 491422.3614 133156.709E 30 1477 76.12 712 712 712 712 712 31 1476 76.13 713 713 713 713 713 31 1476 76.13 713 713 713 713 713 33 1476 76.13 491422.35984 133252.788 715 34 1497 76.16 491422.2701 133252.788 35 1482 16.27 147 162.22 13321.1676 36 1483 16.28 491423.6944 133211.6766 36 1483 16.28 491423.69344 133211.6766 36 1483 16.28 491423.69344 133211.6766 36 1483 16.28 491423.69304 133117.8526 36 1483 16.29 149 16.23 491423.69304 373 16.441 16.29 149 16.23 491423.69304 39 16.491 16.23 491423.69304 133117.8526 39 16.491 16.31 491423.69304 133114.7916 39 16.491 16.31								
30 1477 7612 712 7612 491422.5594 133159.6036 311 1478 7613 711 713322.7284 133322.7284 32 1479 7614 714 7614 491423.62N 133222.7284 33 1480 7615 715 712 7614 714 34 1481 7616 716 7614 714 7614 34 1481 7616 716 7616 491423.62N 13322.5928 35 14621 1627 147 716 7616 491423.62N 36 14621 1627 147 1676.1 491423.62N 133211.6705 36 14621 162.2 147 162.9 491433.5841 133211.6705 36 14621 162.9 491423.6841 1332116.857 1332116 37 14641 162.9 491423.6841 1332116.857 1332116.857 39 14641 163.1 491427.685841								
31 1478 7613 7712 76.13 4914423.147N 13322.728E 32 1479 76.14 714 76.14 491442.02N 33 1480 76.15 7715 76.15 491442.02N 34 14817 76.16 491442.02N 13322.9079E 35 1482 76.15 7715 76.16 36 1482 76.27 491440.02N 1332118.837E 36 1482 16.27 14716.28 491442.908H 37 1442 16.29 149116.2.8 49142.908H 38 1463 16.29 49142.080H 1331116.96E 39 1468 16.30 159116.3.0 491422.080H 39 1468 16.31 159116.3.1 491422.080H 40 1447 1373 14776E 39 1468 16.31 159116.3.0 491427.080H 39 1468 16.31 159116.3.1 491427.080H 40 1447 159137.4 193174.776E								
32 4797 7614 7714 76.14 491423.62N 13325.623E 33 41490 76.15 7715 76.15 4914422.62N 133226.079E 34 4161 76.16 7715 76.15 4914422.6841 133221.679E 35 41421 76.16 771 162.7 447143.6841 133211.679E 36 4421 162.8 441 162.9 491422.6841 133211.679E 36 4421 162.9 1441 162.9 491422.6541 1533117.637E 39 4421 163.0 159 16.30 491427.6591 153111.637E 39 4429 163.1 159 16.31 491427.68541 153114.579E 39 4429 173.1 4991 37.4 49143.151 15314.779E			712 76.1					
33 1480 7615 775 76.15 49144.227N 1332 9079E 34 1481 76.16 776 76.16 49142.427N 1332 9079E 35 1481 76.16 776 77.16 49142.9804M 1332 11676E 35 1482 16.27 147 162.02 49142.9304M 1332 116782E 36 1483 16.28 149142.9304M 1333 117.832E 37 1484 16.29 1491 162.9 49142.9304M 1333 115 95E 38 1485 16.30 49142.9305M 1333 115 95E 1107 39 1485 16.31 151 16.31 49142.905M 1331 11.775E 39 1489 16.31 151 16.31 49142.7805M 1331 11.775E 39 1489 16.31 151 16.31 49142.7805M 1331 11.776E							1	
34 14617 7616 776 76.16 49*142.6844 137271 879E 35 1462 1627 1471 1627 49*142.6844 137371 837E 36 1462 1627 1471 1627 49*142.65844 137371 837E 36 1463 1628 1491 1628 49*1428 5134 137311 837E 30 1464 1628 49*1428 5084 137311 837E 30 1464 1629 1491 623 49*1428 5084 30 1464 1629 1491 623 49*1428 5084 30 14691 1631 13311 637E 1073116 32E 30 14981 1631 13311 637E 1073116 32E 30 14991 734 1497174 197117 837E 30 1491 1631 133114 371E 1107 30 1491 1631 133114 371E 1107 30 1491 174 197117 837E 1107 30 1491 1631 133114 371E 1107 30 14991 1631 133114 3707E 1107								000 000
35 1442 1627 147 1627 491403644 133116837E 36 1443 1628 1491403644 1331178637E 37 1444 1629 4491425 19084 13311782E 37 1444 1629 491426 193117375E 13311759E 38 1463 1633 15011633 491427.0854 133111579E 39 1468 1633 15011633 491427.0854 133114.77E 40 1447 37.4 49143.1518 133114.77E 1107 103114.77E								307
36 1433 1128 149 116.28 497 1127 177 1252 37 1444 16.29 149 162.9 497 422 5960 1573 177 552 537 1443 162.9 149 162.9 497 422 5860 1573 177 552 159 149 162.9 497 422 5844 1573 1573 1573 1573 1573 1573 1573 1573 1573 1573 1573 1537 1537 1537 1537 1537 1573 1573 1573 1573 1537							942	
38 1485 18.30 150 18.30 49*1428 3841 13*3*115 795E 39 1466 16.31 151 16.31 49*1427 856N 153*114.71E 40 1487 37.4 49*143 154 19*3*147.70E 19*3*147.70E	36					13"31'17.832E	108	
39 1488 1631 151 1631 491427 8684 1331 1471427 8684 133144.71E 40 1487 1374 297 1374 49143.151 133143.707E								
40 1487 37.4 297 37.4 49'14'3.15N 13'31'43.707E								
								1100 1000 7.100
							N N	
			296 37.3		49°14'4.094N		X III	





Figure 6, Table of content and data







3. Future use of the GIS database

The aim is to use the collected data to a complex management system which will be used for day-to-day management and as source of information for strategic planning. At the moment, the GIS map is used for public lighting mainly. The data about buildings, energy consumption and other operational data are collected in different softwares and databases. The city representatives tend to merge all existing data to a software which will be able to cooperate with existing E-manažer software, GIS databases and other software in use.

Within the project, the GIS database will be used for creation of other deliverables in WP2 (D.T2.2.1 Analysis of lighting situations) and WP3 (D.T3.1.1 Analysis of the global lighting situation at pilot municipality, D.T3.1.2 Selection of pilot locations & form of lighting application, D.T3.1.3 Analysis of the specific lighting situation).

3.1. Impact and benefits of the tool for the concerned territories and target groups

The main target groups are the employees of the administration and the employees of the company who are responsible for maintenance and service of the luminaires. The GIS database improve the day-to-day management and will ensure the existence of actual information about public lighting in the town of Sušice. In addition, the system facilitates the collaboration between the city and its service provider. So it is possible to match the work on individual luminaires and to ensure the control of municipal company. Finally, the GIS database will provide actual information for municipal planners and will improve the strategic planning. It provides an overview about the existing lighting standard and will be used to recognize places with insufficient lighting at first glance.

3.2. Sustainability of the tool and its transferability to other territories and stakeholders

Municipal representatives and municipal company that is responsible for public lighting will manage GIS databases in the future.

The GIS database will be used as pilot example for other municipalities in CZE and will be used as best example within the project workshops and conferences.